Architecture of Budhist temple







Book specifications

Title: Buddhist Temple in Kabul City Author: Dr. Hashmatullah, Atmar, Editor: Cover page design: Dr. Hashmatullah, Atmar Press: Number of prints: 30 Date of publication: May-June/2025 Whatsapp: +93799376998 Email address: atmar_hashmatullah@yahoo.com

Note:

All rights, including rewriting, printing, duplicating, copying, translating and filming, are pursued. Quotation of the material by mentioning the source according to the accepted criteria is without hindrance. (c) ketabton.com: The Digital Library

Buddhist Temple in Kabul City

Contents

Title

Page

First cover page	1
On the name of God	2
Book specifications	3
Contents	4
Introduction:	5
Location picture	8
Preface:	9
Buddhist architecture:	11
Sources:	54
Published book list	55
Books in progress	61
If time and possible	62
Last Cover page	63

Introduction:

الحمد الله رب العالمين والعاقبة للمتقين ولا عدوان إلا على الظالمين، والصدلاة والسلام على خاتم النبيين، وعلى آله وأصحابه أجمعين، ومن تبعهم بإحسان إلى يوم الدين وبعد :

(إِنَّ الدِّينَ عِنْدَ اللَّهِ الْأِسْلامُ ⁽) (وَمَنْ يَبْتَغِ غَيْرَ الْأِسْلامِ دِيناً فَلَنْ يُقْبَلَ مِنْـهُ وَهُـوَ فِي الْمَاخِرَةِ مِنَ الْخَاسِرِينَ^٢)

"Indeed, Islam is the preferred religion before the Lord."

Whoever chooses a religion other than Islam will never be accepted, and he will be among the losers (sinners) in the hereafter.

Endless praise and limitless thanks to God Almighty, who created the world with all its secrets, full of wonders and beauties, the day for worship and work, and the night for rest so that all the tiredness of the day is removed with it. Early in the morning, wake up with the remembrance of Allah and move to obtain halal sustenance.

I thank you for creating the earth rich in minerals, water, and air for the survival of humans, animals, insects, and plants so that they can eat, drink, and not give up.

Humans were created by the best of creations with great intelligence and special emotions, so they are very different and the best of creations.

I am very happy that he blessed me with the last prophet and perfect religion and blessed me with good health so that I can share with my Muslim brothers the small window of knowledge and treasures he has given me.

Lord!

Make your way easy for us, so that we do not see or know anyone other than you; bring our essence and existence to the point of annihilation (destroy, annihilate); so that there is no suspicion of egoism (arrogance); let there not be pride and arrogance in our existence; and let us be your pure servants.

Dear readers!

This time, I wanted to start a new research project called "Buddhist Temple in Kabul City" and share

good and fruitful pictures about the temple with detailed and comprehensive maps with my book lovers and readers.

The fans of my books are not only architects and engineers; they shouldn't be, because I want to change my writings day by day so that the fans of each sector will increase.

Note:

1. All experts and those who read this book are respectfully requested to share their opinions, suggestions, and criticisms with me for revising this book.

Whatsapp: 0093799376998 With respect Dr. Hashmatullah Atmar



Location picture of the temple by Google Earth

Preface:

Afghanistan is a landlocked country located in the heart of the Asian continent that borders China, Tajikistan, Uzbekistan, Turkmenistan, Iran, and Pakistan.

3/4 is a high mountain with rich mineral reserves.

That is why it has always attracted the attention of the world, and most of it has invaded the military powers of the region and the world and caused great blows to humans, construction, and urbanization.

The geography of Afghanistan is arid and mountainous; the Hindu Kush Mountains run northeast to southwest and divide the Northern provinces from the rest of the country. The government system is an Islamic Emirate; the chief of state and head of the Emirate is the Emir. Afghanistan has a controlled economic system in which the central emir directs the economy regarding the production and distribution of goods. Afghanistan is a member of the South Asian Association for Regional Cooperation (SAARC).

The architecture of Afghanistan refers to the architecture within the borders defining the modern country, with these remaining relatively unchanged since 1834.

As the connection between the three major cultural and geographic centers of Central Asia, the Indian subcontinent, and the Iranian plateau grew, the boundaries of the region prior to this time changed with the rapid advancement of armies, with the land belonging to a vast range of empires over the last two millennia.

The diversity of Afghan history allows for the diversity that exists in the country's architecture and architectural remains, with influences ranging over time from Greek to Persian to Indian to Chinese to European in recent centuries.

A range of religious influences over time is also reflected, with evidence primarily exhibiting early Buddhist, Zoroastrian, and Islamic inspiration.

Buddhist architecture:

The arrival of the originally nomadic Kushans from Central Asia added a new element to the already eclectic nature of the architecture of Afghanistan.

The establishment of the Kushan Empire invigorated existing traditions and reasserted international connections, encouraging the spread of Buddhism into Afghanistan.

With the advent of the Iron Age in Central Asia, the first indications of circular city planning are evident, typical across the Iranian plateau from this point. The circular form most likely had defensive intent as its origin.

Parts of the major historical cities, such as Balkh and Kandahar, have evidence of ramparts with foundations dated back to this period, with characteristic mud-brick construction and towers at regular intervals.



A picture of the ruins of a Buddhist temple after renovation



A picture of the way to the Buddhist temple



A picture of the way to the Buddhist temple



A picture of the ruins of a Buddhist temple after renovation

(c) ketabton.com: The Digital Library



A picture of the ruins of a Buddhist temple after renovation



A picture of the ruins of a Buddhist temple after renovation



A picture of a Buddhist temple after renovation



Picture of the west entrance to the Buddhist temple

A citadel was also commonly situated within the center of these structures, indicating that these settlements also operated as administrative centers and marketplaces.

This tradition of defensive architecture was spread and maintained across much of Central Asia from the beginning.




A picture of the interior of a Buddhist temple



Picture of measuring for a Buddhist temple



Picture of the interior worship hall and entrance pundit room in a Buddhist temple



Picture of the interior worship hall in a Buddhist temple



Picture of the interior worship hall in a Buddhist temple



Picture of the interior worship hall in a Buddhist temple



Picture of the interior worship hall in a Buddhist temple

With the establishment of the Kushan Empire, both political and dynastic centers were established, with one such dynastic center identified in Afghanistan at Surkh Kotal, established during the height of Buddhism in Afghanistan.

Excavations of the site revealed a monumental set of stairs leading down the hillside from a Kushan temple, built in the first half of the 2nd century AD.

Zoroastrian associations are possibly evident in fire worship symbols and exist alongside Buddhist architectural features.

Hellenistic pilasters and column bases alongside limestone with Greek letter inscriptions in an unknown language are evidence of Western influence, while Iranian influences may also exist within the concept of a monumental dynastic center.

Kabul City Buddhist Temple (Dargah) is one of the old and spectacular buildings of the Khwaja Safa area, and it is located on the level of Khwaja Safa Shrine on the south side of old Kabul City in the middle of Shir Darwaza (lion gate) mountain.

The stone building has two parts, namely, the large prayer hall, which is in the form of a rectangle (north-south) in a plan, and the long east-west rectangular part, which includes the Pundit and nine other rooms.

Each room has a separate entrance, and according to the information of the servant from the old Hindu man who had a traditional treatment shop in Shur bazar, these rooms were used as a guest house for those who came here from different provinces or distant areas for worship.

The entrances and open space for lighting were without plaster, as were all the arches, including the domes of each room.

Clay is made with lime and sand. In the prayer room towards the south (mountainside), niches have been observed, which were used for worship tools, but in the middle of this room, arches and a wall heater (fireplace) can also be observed, which indicates the existence of windows in the past.

Which has been destroyed over time, removed, or stolid by some people in the wintertime.

The roof of the guest and passenger rooms looks completely smooth from the top of the mountain, except for the worship room.

The worship hall has an external dome cover, and the height of the middle of the dome is 140 cm from the roof level with the small hole of the open skylight, which can be used for ventilation and light.

The wall's width is 140 cm at the base, but it proportionally decreased in height like a pyramid made of Local Mountain stone.

The used mortar for the stone walls is a mix of lime, river sand, and water.

But for the top parts of domes and arches, red brick with the motioned size of 24 cm by 24 cm by 5 cm is used.

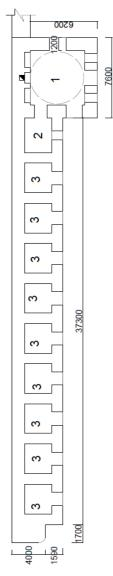
In addition, we can see lime plaster work on the ceiling, interior, and exterior walls.

The internal war between different Mujahidin parties, who got control of Kabul city in the spring of 1994, destroyed 60% of the city, including public and residential blocks, houses, monuments, hospitals, businesses, markets, historical, military, and worship buildings such as mosques and Buddhist temples.

The measurements are explained in the pictures and drawings below.



A picture of the ruins of a Buddhist temple after the internal war



Plan of the existing Buddhist temple

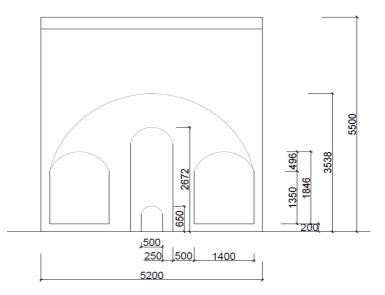
1-Worship hall
2-Pundit room
3-Guest room



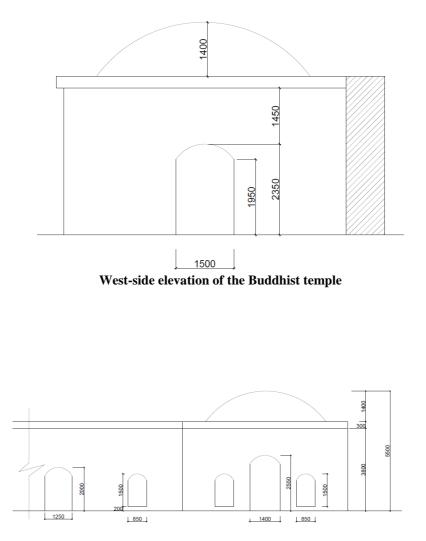
Front elevation of the existing Buddhist temple



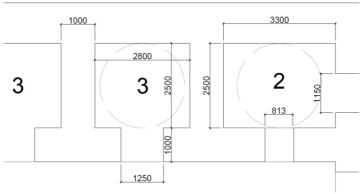
Interior picture of the worship hall in a Buddhist temple



Drawing of the inner wall (south) of the prayer hall in a Buddhist temple

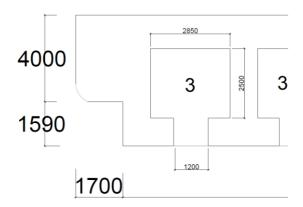


Fragment elevation (long view) of the Buddhist temple



Fragment plan of the Buddhist temple

- 2- Pundit room
- 3- Guest room



Fragment plan of the Buddhist temple



North elevation of the worship hall of the Buddhist temple after renovation



Pictures of the entrance (west side) to the Buddhist temple



Interior pictures of the lower part of the Buddhist temple after renovation



Interior pictures of the upper part of the Buddhist temple after renovation



Ceiling picture of the dome of the worship hall of a of a Buddhist temple



Entrance door opening picture of the pundit room from the worship hall in the Buddhist temple's



Pictures from the worship hall to the veranda of the Buddhist temple



Ceiling picture of one residence room of the Buddhist temple



Front elevation Pictures of the Buddhist temple after renovation from the west



Front elevation Pictures of the Buddhist temple after renovation from the east




Gust room interior picture



Pictures of bricks for the renovation of a Buddhist temple



Front elevation Pictures of the Buddhist temple after renovation from the east



Front elevation Pictures of the Buddhist temple after renovation from the east



Front elevation Pictures of the Buddhist temple after renovation from the north



Roof panorama (covering) of the Buddhist temple during renovation



Worship hall roof panorama (covering) of the Buddhist temple during renovation



Guest room roof panorama (covering) of the Buddhist temple during renovation



Guest room roof panorama (covering) of the Buddhist temple during renovation



Panoramic pictures of the Buddhist temple after renovation

It is worth mentioning that the Buddhist temple building is 270 meters above Kabul city level and 2061 meters above sea level; it is located on the slopes of Shir Darvaza Mountain, on the upper part of the Khwaja Safa Recreational Complex, and near the natural water spring that the people of the nearby villages use for their needs. It seems that dozens of people visit the above complex every day to have fun and see the existing buildings.

But on the first day of the New Year (Nowruz), hundreds of residents of the lower areas, Shur bazar, and other places of Kabul, including Hindus and Muslims, get together as close friends and good neighbors and have fun with sweets prepared in Shur bazar, such as Jalebi and Mithai with green tea, and return to their homes in the evening.

If we compare the building materials of the Buddhist temple along with the wall of Kabul Balahesar, which is not far away and on the east side of the same temple on the hill connected to Shir Darvaza mountain, especially the remaining temples in its inner area, it can be concluded that both buildings were built in the 5th century AD.

It seems that the people who were living around those places were Buddhists.

Sources:

- 1. Mud and Wood Architecture (Old City of Kabul)
- 2. Field research

Published book list

- 1. Architecture of Afghanistan
- 2. Information, design principles, and rules in architecture (hospitals department)
- 3. Golden guide

(For professors of technical and construction institutes in Afghanistan)

- 4. Technical drawing (a step towards the world of engineering) first volume
- 5. Technical drawing (a step towards the world of engineering), second volume
- 6. Information, design principles, and rules in architecture (administrative section)
- 7. The pure architecture of Kabul city (Morad Khani)
- 8. Architecture of Kabul City (Bi Bi Mehro)
- 9. Afghanistan in the century of technology
- 10.Climate zoning and earthquakes in Afghanistan
- 11.Charity is ongoing in the engineering world.

12.Pure learning, from design to supervision The first volume (1990–2021)

13.A true story with architectural scale

- 14.Escape from the country with documentary images
- 15.The role of Muslim scientists in architecture and engineering
- 16.Mud work in Afghanistan
- 17. The establishment of the first mosques by Afghans in Australia
- 18. Pure learnings from design to supervision

The second volume (1990–2021)

- 19.Jam minaret is an inspiration for Qutub Minar
- 20.Jam Minaret is Inspiration for Qutub Minar
- 21.Pure learning, from design to supervision

The third volume (1990–2021)

- 22.Jam minaret or Kalyan (Klan)
- 23.Mud and wood architecture (architecture of the old city of Kabul), volume I
- 24.Mud and Wood Architecture (Architecture of the Old City of Kabul), Volume II
- 25.Mud and wood architecture (architecture of the old city of Kabul), volume III
- 26.Where there is no law,(irregularity in Afghan architecture)

- 27. Modern mosques (past and present)
- 28.Make it soon. (Mud bamboo is earthquake-resistant.)
- 29.Information, design principles, and rules in architecture (Mosques section)
- 30.Information, design principles, and rules in architecture (school section)
- 31. The art and craft of wood in Morad Khani
- 32. The art and craft of goldsmiths in Murad Khani
- 33.Nothing (forty true stories)
- 34. The pure architecture of Kabul city (Presentation at Kabul Polytechnic University)
- 35.40- forty
- 36. Majnoon and Gulchen (Pashto novel)
- 37.In search (Dari novel)
- 38.Differences bring differences (picture book).
- 39.A collection of religious lessons by Maulvi Sahib Khairullah Makhdoom (first volume)
- 40. The snow melts.
- 41.Technical Drawing (A Step Towards the World of Engineering, Volume 3)
- 42. Arzo and Omid (Dari novel)
- 43.Old Hunter (Pashto Novel)
- 44. Funny animals (Pashto novel)

- 45. The beginning of Islamic architecture
- 46.Funny animals (Dari novel)
- 47.A collection of religious lessons by Maulvi Sahib Khairullah Makhdoom (Volume II)
- 48.A Lover of the Flute in Kacha Garay (Pashto novel)
- 49. Architecture of Hashmat Khan Castle
- 50. The love of an Afghan boy and an Azari girl
- 51. Architecture of dry gardens and parks
- 52.Students love a teacher in a class (Pashto novel).
- 53. The Love of the Miller (Pashto novel)
- 54.Construction progress in the Islamic system
- 55.Shepherdess (Pashto novel)
- 56.Illiterate Sage (Pashto novel)
- 57. Circulation of Love (Pashto novel)
- 58.(BIM) in my own language (the world's fastest procedure for architects and engineers).
- 59.A collection of religious lessons by Maulvi Sahib Khairullah Makhdoom (Volume III)
- 60.Seydu and Eidu: childhood friends (Pashto novel)
- 61.One Month Bride (Pashto novel)
- 62.Drops of Necklaces (A Few Stories of a Man)

- 63. The pure architecture of Kabul city (Morad Khani)
- 64.Little Girl Merchant (Pashto novel) Kabul city architecture: Bi Bi Mehro
- 65.Famous Drug User (Dari Novel)
- 66.Scary Flood (Pashto novel)
- 67.Hardworking judge (Pashto novel)
- 68. The difference between old and new mosques
- 69. Mother Killer (Pashto Novel)
- 70. Ender's mother (Pashto novel)
- 71.A collection of religious lessons by Maulvi Sahib Khairullah Makhdoom (Volume 4)
- 72.Crazy Mullah (Pashto novel)
- 73. Young Martyr (Pashto novel)
- 74.Warm quilt (Pashto Novel)
- 75.Nurak Aka (Pashto Novel)
- 76.Gharibak (Pashto novel)
- 77. The Sweet and Hot of Life (Pashto Novel)
- 78.Al-Ma'a (Pashto novel)
- 79.A collection of religious lessons by Maulvi Sahib Khairullah Makhdoom (the fifth volume)
- 80.Literary sticks (in Dari and Pashto)
- 81. Municipality worker (Pashto Novel)
- 82.An undersoil city near the Aynak copper mine (in Pashto)

- 83.An undersoil city near the Aynak copper mine (in Dari)
- 84.Containerized buildings (in Dari language)
- 85.Containerized buildings (in Pashto)
- 86.Buddhist Temple in Kabul City

Books in progress

1. The art of calligraphy and miniature in Murad Khani

- 2. Clay art in Morad Khani
- 3. Crazy wolf
- 4. White crow
- 5. Hot oven
- 6. Gray monkey
- 7. Bird in the cage
- 8. Untimely rain
- 9. End of life

If time and possible

- 1. Mud work (Pakhsa) in Afghanistan in English
- 2. History of Afghan architecture
- 3. Skyscraper houses
- 4. Relationship between the past, present, and future in architecture
- 5. 5. Talent, speed, and economy in Afghan architecture
- 6. Devil of Light
- 7. Memories

(c) ketabton.com: The Digital Library

Get more e-books from www.ketabton.com Ketabton.com: The Digital Library